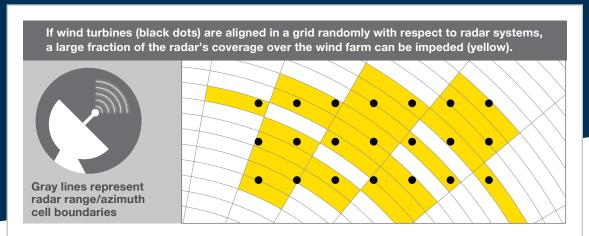
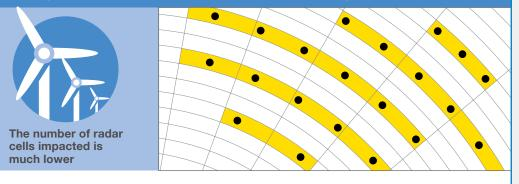
MIT LINCOLN LABORATORY



Radar-Optimized Wind Turbine Siting



By aligning the wind turbines relative to the radar systems, clear area (white cells) can be opened between wind turbines to restore radar coverage.



The Radar-Optimized Wind Turbine Siting (ROWTS) technique calculates where to locate wind turbines such that they present minimal interference to the performance of radar systems. Published as open-source software, ROWTS is an aid to builders of wind farms, enabling them to plan a site layout that decreases impacts to radar systems, allows space for the desired density of turbines, and circumvents obstructions such as buildings, roads, and rivers. ROWTS capabilities could help streamline the roll-out of wind-powered energy infrastructure.

LINCOLN LABORATORY MASSACHUSETTS INSTITUTE OF TECHNOLOGY

KEY FEATURES

- ROWTS
 recommendations
 achieve the same
 density of turbines
 as industry-standard
 practices achieve for
 a wind farm
- Decreased impact on radar systems may facilitate a speedy and modification-free permitting process
- ROWTS keeps down costs because its interferencemitigation strategy maintains wind turbine density without requiring the acquisition of additional land

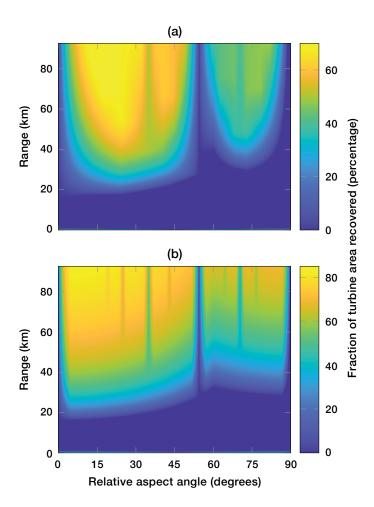
Motivation

The current emphasis on renewable energy options has spurred the development of wind farms. Yet, concerns about the wind turbines' impact on critical radar systems, such as weather and air traffic control radars, often inhibit wind farm construction. The turbines, which strongly reflect electromagnetic waves, are seen by radar systems as large objects, but the turbines' fast rotation speed renders ineffective the Doppler processing that radars typically use to avoid interference caused by objects like tall structures or mountains.

Solution

The ROWTS software plots a grid for locating wind turbines to lessen the interference (or clutter) they produce to radar transmissions. The placement of the wind turbines is staggered such that the regions "contaminated" by turbine-induced clutter overlap, thereby minimizing the total area contaminated.

Combining this staggered siting with the industry-standard practice of tuning radar systems near wind farms to be desensitized to turbine-induced clutter, ROWTS optimizes the land area required for the farm. By enabling developers to deploy a desired number of turbines on a land footprint smaller than that achieved by traditional site plans, ROWTS decreases the purchase costs of the necessary acreage and increases the likelihood of finding a large enough site with potentially low impact to radars. The prudent use of land while preserving radar performance may prevent delays in or denials to permits for wind farm construction.



Wind turbines reduce the performance of a radar in a region around them. This graphic shows the percentage of the affected region that is reduced by applying ROWTS as a function of the distance between the radar and wind farm and the relative angle between the radar and prevailing winds, relative to the wind farm. Shown are results from lab-run simulations for (a) a present-day radar and (b) a potential future radar.

INTERESTED IN ACCESSING THIS TECHNOLOGY?

This software is available at https://github.com/mit-II/wt-siting

INTERESTED IN WORKING WITH MIT LINCOLN LABORATORY?

https://www.ll.mit.edu/partner-us

Contact the Technology Ventures Office tvo@ll.mit.edu

MORE INFORMATION

D.J. Brigada and J. Ryvkina, "Radar-Optimized Wind Turbine Siting," *IEEE Transactions on Sustainable Energy*, vol.13, no. 1, January 2022.